# These documents have been scanned! Do not place un-scanned documents beneath this notice! Do not remove this notice from this file!

GPO Jacket No. 560-102 Print Order 61540 Rise Business Services, LLC Job=AZ15 5/13/2019

Box Number= AZ15044

Claim Begin-End: AMC417723-AMC417723

1 Initial Receipt

### United States Department of the Interior Bureau of Land Management

Receipt

LANDS/RECREATION & PLANNING ONE N CENTRAL AVE PHOENIX, AZ 85004 -2203 Phone: 602-417-9200

No:

2663944

Transaction #: 2744999 Date of Transaction: 10/04/2012		ENTERED INTO COMPUTER
	CUSTOMER:	UCT 09 2012 1B
SERGIO ALONSO 616 E 8TH ST MINDEN,NE 68959-1356 US		

LINE #	QTY	DESCRIPTION	REMARKS	UNIT PRICE	TOTAL
1	1.00	LOCATABLE MINERALS / MINING CLAIMS- NEW,UNADJUD, ONE OR MORE AUTH NOS / NEW MINING CLAIM LOCATION FEE \$34 CASES: AMC417723/\$34.00		- n/a -	34.00
2	1.00	LOCATABLE MINERALS / MINING CLAIMS- NEW,UNADJUD, ONE OR MORE AUTH NOS / NEW MINING CLAIM MAINT FEE \$140 CASES: AMC417723/\$140.00		- n/a -	140.00
3	1.00	LOCATABLE MINERALS / MINING CLAIMS- NEW,UNADJUD, ONE OR MORE AUTH NOS / NEW MINING CLAIM PROCESSING FEE \$15 CASES: AMC417723/\$15.00		- n/a -	15.00
TOTAL: \$189.00					

		PAYMENT INFORMATION		
1	AMOUNT:	189.00	POSTMARKED:	N/A
	TYPE:	CHECK	RECEIVED:	09/27/2012
	CHECK NO:	1375		
		ALONSO, SERGIO		
		616 E 8TH ST MINDEN NE 68959-1356 US		

	REMARKS	
TEMP. RECEIPT #181576		

## These documents have been scanned! Do not place un-scanned documents beneath this notice! Do not remove this notice from this file!

GPO Jacket No. 560-102
Print Order 61540
Rise Business Services, LLC
Job=AZ15 5/13/2019



Box Number= AZ15044



Claim Begin-End: AMC417723-AMC417723

2 Correspondence

# NO DOCUMENTS FOUND

NO DOCUMENTS FOUND NO DOCUMENTS FOUND

## These documents have been scanned! Do not place un-scanned documents beneath this notice! Do not remove this notice from this file!

GPO Jacket No. 560-102
Print Order 61540
Rise Business Services, LLC
Job=AZ15 5/13/2019

Box Number= AZ15044

Claim Begin-End: AMC417723-AMC417723

3 Transfers

# NO DOCUMENTS FOUND

NO DOCUMENTS FOUND NO DOCUMENTS FOUND

## These documents have been scanned! Do not place un-scanned documents beneath this notice! Do not remove this notice from this file!

GPO Jacket No. 560-102 Print Order 61540 Rise Business Services, LLC Job=AZ15 5/13/2019

Box Number= AZ15044

Claim Begin-End: AMC417723-AMC417723

4 Miscellaneous



# NO DOCUMENTS FOUND

NO DOCUMENTS FOUND NO DOCUMENTS FOUND

## These documents have been scanned! Do not place un-scanned documents beneath this notice! Do not remove this notice from this file!

GPO Jacket No. 560-102 Print Order 61540 Rise Business Services, LLC Job=AZ15 5/13/2019

Box Number= AZ15044

Claim Begin-End: AMC417723-AMC417723

5 Annual Filings

#### DEPARTMENT OF THE INTERIOR BUREAU OF LAND MANAGEMENT MINING CLAIMS

MC Maintenance Fees Paid Through the BLM Pay Portal

(by Date Paid)

Page 91 Of 723

**CBS Receipt: 4242180** 

Run Date/Time: 9/11/2018

Printed For Lead File # AMC417723

Agency Tracking ID: 1534960944

Assessment Year: 2019
Paid On: 8/22/2018

Number of BLM Serial Nr: 2 Total Amount Paid: \$310.00

Claim Name	BLM Serial No	Lead File No	Amount Paid
GOLD BULLION	AMC417723	AMC417723	\$155.00
MONTEVIDEO	AMC427710	AMC427710	\$155.00

### United States Department of the Interior

**Bureau of Land Management** 

Receipt

BUSINESS & SUPPORT SVCS DIV ONE N CENTRAL AVE SUITE 800 PHOENIX AZ 85004 -4427

PHOENIX, AZ 85004 -4427 Phone: 602-417-9200 No:

4242180

**Transaction #:** 4357610

Date of Transaction: 08/22/2018

**CUSTOMER:** 

SERGIO E ALONSO

PO BOX 12855

CHANDLER, AZ 85248 US

LINE #	QTY	DESCRIPTION	REMARKS	UNIT PRICE	TOTAL
1	1.00	LOCATABLE MINERALS / MINING CLAIMS- NOT NEW-UNADJUD,ONE AUTH NO. ONLY / MINING CLAIM MONEY RECEIVED CASES: AMC427710/\$310.00		- n/a -	310.00
			TOTA	AL:	\$310.00

	PAYMENT INFORMATION						
NOTE: I	NOTE: Items will appear on credit card statement as "BLM O Mining Claim".						
1	AMOUNT:	310.00	POSTMARKED:	N/A			
	TYPE:	CREDIT CARD	RECEIVED:	08/22/2018			
		SERGIO E ALONSO PO BOX 12855 CHANDLER AZ 85248 US					
	<u> </u>	XXXXXXXXXXXX6633	AUTH CODE:	03340D			
	NAME ON CARD:	SERGIO E ALONSO					
	SIGNATURE:						

REMARKS

Run Date: 08/28/17

DEPARTMENT OF THE INTERIOR BUREAU OF LAND MANAGEMENT MINING CLAIMS

MC Maintenance Fees Paid Through the BLM Pay Portal

CBS Receipt: 3951241

Printed For Lead File # AMC417723

Run Time: 12:44 PM

Agency Tracking ID: 1503417953

Number of BLM Serial Nr: 1

Assessment Year: 2018
Paid On: 08/22/2017

Total Amount Paid: \$155.00

Claim Name	BLM Serial No	Lead File No	Amount Paid
GOLD BULLION	AMC417723	AMC417723	\$155.00

United States Department of the Interior Bureau of Land Management

Receipt

BUSINESS & SUPPORT SVCS DIV ONE N CENTRAL AVE SUITE 800 PHOENIX, AZ 85004 -4427

No:

3951241

Phone: 602-417-9200

**Transaction #:** 4060970

Date of Transaction: 08/22/2017

**CUSTOMER:** 

SERGIO E ALONSO PO BOX 12855

CHANDLER, AZ 85248 US

LINE #	QTY	DESCRIPTION	REMARKS	UNIT PRICE	TOTAL
1	1.00	LOCATABLE MINERALS / MINING CLAIMS- NOT NEW-UNADJUD,ONE AUTH NO. ONLY / MINING CLAIM MONEY RECEIVED CASES: AMC417723/\$155.00		- n/a -	155.00
	TOTAL: \$155.00				

PAYMENT INFORMATION						
NOTE: It	NOTE: Items will appear on credit card statement as "BLM O Mining Claim".					
1	AMOUNT:	155.00	POSTMARKED:	N/A		
	TYPE:	CREDIT CARD	RECEIVED:	08/22/2017		
		SERGIO E ALONSO PO BOX 12855 CHANDLER AZ 85248 US				
	CARD NO:	XXXXXXXXXXXXX6633	AUTH CODE:	01201D		
	NAME ON CARD:	SERGIO E ALONSO				
	EXPIRES: 08/2019					
	SIGNATURE:					

REMARKS	
<del></del>	
·	

			7	<u></u>
MAINTENANCE FEE PAYMENT		0H°	95	3
Claimant Name: SERGIO ALONSO		N.	AUG	RE 1Z S
Address: P.O. BOX 12855	BLM	×	6	OF A
City: CHANDLER State: AZ Zip: 852 48	Date	ARI	TI	T W
Telephone: 308 830 252 1	Stamp	70	2	OFF
E-mail address: alonsouru Oyahoo.com		A	CT	30I.
Signature:				
Check here if this is a change of address		 		

40ac 40ac

LINE NO.	AMC NUMBER	CLAIM/SITE NAME	COUNTY RECORDER DATA (If available)	TWP	RNG	SEC
1	391878	ORO A BOCHA		02105	DISTOE	026
2	391880	CHARRUA		0100 N	001010	014
3	427710	MONTEVIDEO		0080N	0020E	009
4	417723	604 BULLION	7	0040N	0100 W	012
5						
6						
7	·					
8						
9						,
10						

List additional claims on Form MCF114.

Bureau of Land Management Arizona State Office

www.blm.gov/az/

No. of Claims\*: 4 x \$155 = \$930,

Check No: C Init. Receipt No.: 3632283

For BLM Use Only

 $^{*}$  \$155 per lode mining claim, mill site, or tunnel site; and \$155 for each 20 acres or portion thereof for each placer mining claim.

Form: MCF112 Revised July 2014

## United States Department of the Interior Bureau of Land Management

Receipt

DIV OF LANDS, MINRLS & ENERGY ONE N CENTRAL AVE PHOENIX, AZ 85004 -4427 Phone: 602-417-9200

No:

3632283

**Transaction #: 3736091** 

Date of Transaction: 08/16/2016

**CUSTOMER:** 

SERGIO ALONSO PO BOX 12855

CHANDLER, AZ 85248-0031 US

LINE #	QTY	DESCRIPTION	REMARKS	UNIT PRICE	TOTAL
1	1.00	LOCATABLE MINERALS / MINING CLAIMS- NOT NEW-UNADJUD,ONE AUTH NO. ONLY / MINING CLAIM MONEY RECEIVED CASES: AMC391878/\$930.00	2017 MAINT (4)	- n/a -	930.00
	TOTAL: \$				\$930.00

	PAYMENT INFORMATION						
NOTE: It	NOTE: Items will appear on credit card statement as "Bureau of Land Mgmt CO".						
1	AMOUNT:	930.00	30.00 POSTMARKED: N/A				
	TYPE:	CREDIT CARD	RECEIVED:	08/16/2016			
	•	ALONSO, SERGIO PO BOX 12855 CHANDLER AZ 85248-0031 US					
		XXXXXXXXXXXX8209	AUTH CODE:	313694			
	NAME ON CARD:	SERGIO ALONSO					
	EXPIRES:	07/2017					
	SIGNATURE:						

 ·	
REMARKS	

Form 3830-5a (June 2014)

## UNITED STATES DEPARTMENT OF THE INTERIOR BUREAU OF LAND MANAGEMENT

## MAINTENANCE FEE PAYMENT FORM FOR PLACER MINING CLAIMS

391878 417723 427710

Remitter Name: SERGIO ALONSO	
Mailing Address: P.O. Box 50996	
City, State, Zip: PHOENIX AZ 85076	
Check here if this is a change of address.	
	FOR COUNTY RECORDER'S USE

Wac each No. of claims 2

Total due BLM \$ 620,00

- 1. The maintenance fee may be paid by cash, check, money order, Bureau of Land Management (BLM) Declining Deposit Account, or credit card (VISA, American Express, Discover, or MasterCard). Payments must be remitted to the BLM State Office where your claim or site is recorded and received on or before September 1. If the payment is mailed, the envelope must be postmarked by a bona fide delivery service on or before September 1 and received at the proper BLM State Office within 15 calendar days after the due date. Payments may also be made by telephone using a credit card. A complete listing of BLM State Offices with their addresses and phone numbers can be found at <a href="http://www.blm.gov">http://www.blm.gov</a>.
- 2. The maintenance fee for the following claim(s) applies to the assessment year \_\_\_\_\_\_

CLAIM NAME	BLM SERIAL NO.	ACRES IN CLAIM	PAYMENT DUE TO THE BLM (See Instructions on Page 2)	
ORO A BOCHA	AMC 391878 AMC 391880	40	31000	
	,,,,,,,,,,,,,,,,,,,,,,,,,,,,,,,,,,,,,,,		3,0	
			8	
			BLM AZ 1	
			LM AZ STATE OFFIC	
			OFFICE ON A	

Use a separate sheet for additional claim names, serial numbers, and claimant names and addresses.

(Continued on page 2)

CONTINUO OF LAND MANAGEMENT

## MAINTENANCE FEE PAYMENT THRM FOR DE CLAIMS, MILL SITES, AND TONNEL SITES

Remitter Name: SERGIO ALONSO	
Mailing Address: PO BOX 5099 C	
City, State, Zip: PHOENIX AZ 85076	
Check here if this is a change of address.	FOR COUNTY RECORDER'S USE
<ol> <li>The maintenance fee may be paid by cash, check, money or Deposit Account, or credit card (VISA, American Express, D to the BLM State Office where your claim or site is record payment is mailed, the envelope must be postmarked by a brand received at the proper BLM State Office within 15 caler made by telephone using a credit card. A complete listing or numbers can be found at http://www.blm.gov.</li> <li>The maintenance fee for the following claim(s)/site(s) applies</li> </ol>	iscover, or MasterCard). Payments must be remitted led and received on or before September 1. If the ona fide delivery service on or before September 1 dar days after the due date. Payments may also be EBLM State Offices with their addresses and phone
CLAIM/SITE NAME	BLM SERIAL NO.
GOLD BULLION	AMC417723
MONTEVIDEO	AMC 427710
Use a separate sheet for additional claim/site names, serial nu	PHOENIX. ARIZONA mbers, and claimant names and addresses.
(Continued on page 2)	Rom

### United States Department of the Interior Bureau of Land Management

Receipt

LANDS/RECREATION & PLANNING ONE N CENTRAL AVE PHOENIX, AZ 85004 -2203 Phone: 602-417-9200

No:

3352237

Transaction #: 3450127

Date of Transaction: 07/28/2015

CUSTOMER:

SERGIO ALONSO PO BOX 50996

PHOENIX,AZ 85076-0996 US

LINE #	QTY	DESCRIPTION	REMARKS	UNIT PRICE	TOTAL
1	1.00	LOCATABLE MINERALS / MINING CLAIMS- NOT NEW-UNADJUD,ONE AUTH NO. ONLY / MINING CLAIM MONEY RECEIVED CASES: AMC391878/\$930.00	2016 MAINT (4)	- n/a -	930.00
	TOTAL:				\$930.00

	PAYMENT INFORMATION						
NOTE: It	NOTE: Items will appear on credit card statement as "Bureau of Land Mgmt CO".						
1	1 AMOUNT: 930.00 POSTMARKED: N/A						
	TYPE:	CREDIT CARD	RECEIVED:	07/28/2015			
		ALONSO, SERGIO PO BOX 50996 PHOENIX AZ 85076-0996 US					
	CARD NO:	XXXXXXXXXXXX3633	AUTH CODE:	09479Y			
	NAME ON CARD:	SERGIO E ALONSO					
	EXPIRES:	07/2015					
	SIGNATURE:						

 REMARKS	
TODIVIZ ITGES	



### United States Department of the Interior Bureau of Land Management

BUSINESS & SUPPORT SVCS DIV ONE N CENTRAL AVE SUITE 800 PHOENIX, AZ 85004 -4427 Phone: (602) 417-9200

No:

AMC 427710 391878 Receipt 417723



3098743

Transaction #: 3190271
Date of Transaction: 08/11/2014

CUSTOMER:

SERGIO ALONSO 4221 EAST RAY ROAD APT 1086

PHOENIX, AZ 85044

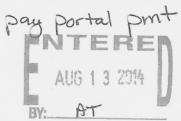
LINE #	QTY	DESCRIPTION	REMARKS	UNIT PRICE	TOTAL
1	1.00	LOCATABLE MINERALS / MINING CLAIMS- NOT NEW-UNADJUD,ONE AUTH NO. ONLY / MINING CLAIM MONEY RECEIVED CASES: AMC427710/\$930.00		- n/a -	930.00
	TOTA				\$930.00

		PAYMENT INFORMATION		
NOTE: It	tems will appear on	credit card statement as "BLM Denver, C	Colorado".	
1	AMOUNT:	930.00	POSTMARKED:	N/A
	TYPE:	CREDIT CARD	RECEIVED:	08/11/2014
		SERGIO ALONSO 4221 EAST RAY ROAD APT 1086 PHOENIX AZ 85044		
	CARD NO:	XXXXXXXXXXXX8209	AUTH CODE:	031739
	NAME ON CARD:	SERGIO ALONSO		
	EXPIRES:	07/2017		
	SIGNATURE:			

REMARKS

This receipt was generated by the automated BLM Collections and Billing System and is a paper representation of a portion of the official electronic record contained therein.

Amc 3391878 391880 417723 427710



## UNITED STA DEPARTMENT OF THE INTERIOR BUREAU OF LAND MANAGEMENT

## CREDIT CARD PAYMENT For Mining Claim Maintenance Fee

391878 400484 417723

NAME SERGIO ADDRESS 616 E. 84	THE SELOW INFORMATION IS THE A 10 NS O 3 St.	RESPONSIB	ILITY OF THE CLAIMANT/OWNE
PHONE # 308 - 830	STATE	NE	ZIP 6895
SEND RECEIPT TO Above addre			
417777	AIM/SITE NAME  BIG BEN # 6	,	20
391880	HARRUA	N	20
			40
3 # of Claim/Site  140.00 Each  3 560 Total Charged S.C., NITTALS;		STAMP	2013 VID VE
ECEIPT 1 2848348		ARIZONA *	SIMIE OFFICE
ENTERED IN CONFESTER	CINIUS		
CATE 8-13-13 MITIALS &	CIAL USE ONLY ·····	7.0	

### United States Department of the Interior Bureau of Land Management

Receipt

LANDS/RECREATION & PLANNING ONE N CENTRAL AVE PHOENIX, AZ 85004 -2203 Phone: 602-417-9200

No:

2848348

Transaction #: 2934044
Date of Transaction: 08/06/2013

CUSTOMER:

SERGIO ALONSO
616 E 8TH ST
MINDEN,NE 68959-1356 US

LINE #	QTY	DESCRIPTION	REMARKS	UNIT PRICE	TOTAL
1	1.00	11011111111111111111111111111111111111	MAINT (3) 2014	- n/a -	560.00
			TOT	AL:	\$560.00

		PAYMENT INFORMATION		
NOTE: It	ems will appear on c	credit card statement as "Bureau of Land	Mgmt CO".	
1	AMOUNT:	560.00	POSTMARKED:	N/A
	TYPE:	CREDIT CARD	RECEIVED:	08/05/2013
		ALONSO, SERGIO 616 E 8TH ST MINDEN NE 68959-1356 US		
	CARD NO:	XXXXXXXXXXXX8209	AUTH CODE:	453773
	NAME ON CARD:	SERGIO ALONSO		
	EXPIRES:	07/2014		
	SIGNATURE:			

45	REMARKS			
	1021111 201210	 	_===	

## These documents have been scanned! Do not place un-scanned documents beneath this notice! Do not remove this notice from this file!

GPO Jacket No. 560-102
Print Order 61540
Rise Business Services, LLC
Job=AZ15 5/13/2019

Box Number= AZ15044

Claim Begin-End: AMC417723-AMC417723

6 Location Notices-Amendments and Supporting Documents

Run Date/Time: 10/09/2012 10:38 AN

(LIVE) Serial Register Page

01 05-10-1872;017STAT0091;30USC26,28,34

Case Type 384101: LODE CLAIM Claim Name: GOLD BULLION

Commodity:

Case Disposition: ACTIVE

Required Maintenance Fee: \$140.00

Total Acres 20.660 Serial Number AMC417723 Lead File Number AMC417723

Page 1 of

Name & Address	a Francis Table 1999		Int Rel	% Interest
ALONSO SERGIO	616 E 8TH ST	MINDEN, NE 68959-1356	CLAIMANT	0.0000000

Mer Twp Rng	Sec	Quadrant	District/Field Office	County
14 0040N 0100	OW 012	NW	HASSAYAMPA FO	MARICOPA
Act Date	Code	Action	Action Remarks	Receipt Number
09/15/2012	403	LOCATION DATE		
09/27/2012	395	RECORDATION NOTICE F	ECD 1	2663944
09/26/2012	484	LOCATION YEAR / MAIN	TENANCE 2013;\$140	2663944
09/26/2012	501	ACCT ADV IN LEAD FIL	E AMC417723;	

Line Nr Remarks

	MINING CL	AIM STATUS REPORT OCT 09 2012
DATA		MTP Checked by
NTERED	OCT 09 2012 (9	GEO Checked by OCT 09 2012 (8
EAD SERIAL	NUMBER AMC 4177	23 thru AMC
OF CLAIMS	& TYPE	CHARGES
#	LODE	Location Fee @ $$34 = $34.00$
#	PLACER	Processing Fee @ \$15 = \$ 15.00
#	ASSOCIATION PLACER	Maintenance Fee @ \$140 = _\$ 140 . UD
#	MILL SITE	Overage ( + ) _\$
	TUNNEL SITE	Shortage (-) \$
		Other Fees \$
		TOTAL \$ 189.00
TOTAL CLAIM	A ACREAGE?	
	ORS?	
	RECEIVED VIA -	TIMELY FILED?  Yes [  No [ ]
	he-Counter[] Mail [X]	
LEGAL DESCR		10W SEC 12
		SEC
		SEC
		SEC
BLM	1 [ ] FOREST SERVICE [ ]	SUBJ TO PL 359: Yes [ ] No [ ]
WILI	DERNESS AREA: No [ ] Yes [ ]	
SPLIT ESTATE	- N/A [ ] SX [ ] PX [ ]	SRHA [ ] OTHER [ ]
Pro	per Notice Filed if Located on Sh	HRA Lands? N/A [ ] Yes [ ] No [ ]
	D MINERALS ON BLM LANDS REQU	JIRE OPENING ORDERS FROM 1944 TO 1993 N/A [ ]
		LY VOID [ ] PVT MINERALS [ ] WITHDRAWN LANDS [ ]
Claimant ac	knowledges that portions of the	following claims(s) site(s) may be void or voidable.
Printed Nar	me of Claimant	Signature of Claimant
rimed Nur	ne or cidinalii	signatore of Claimani

DATE MAY 01 2013 INITIALS PS

LOCATION NOTICE FOR LODE MINING CLAIM	·	РНО	2012	:2
NOTICE IS HEREBY GIVEN that the	BLM	ioe E	2 SEP	<u>-</u> \$  > 
GOLD BULLION lode mining claim has been located	Date Stamp	Ĭ Ķ	~	FCE FST
by SERGIO ALONSO whose current mailing		ARIZ	<i>ح</i> 0	
address is 616 East 8th St		70%	?	J.F.
MINDEN, NE 68959		مندان مقرار	<u> </u>	FICH
The general course of this claim is North	and it is situated in	Maric	opa	
County, Arizona. This claim is 1500 feet in length and				nıns
from the location monument on which this location notice is posted app				
North direction to the North end line and 300 feet in a				
South end line. This claim is marked by six monuments, one at end line of the claim.				f each
The location monument on which this notice is posted is situated within	Section 12	Township	4	
N, Range 10_W_, Gila Salt River Base and Meridian, Ariz	ona and this claim	encompas	ses po	rtions
of the following quarter section (s), section (s), Township (s) and Range				
NW1/4 12,				
Gila Salt River Base and Meridian, Arizona.				<u> </u>
The locality of this claim with reference to some natural object or perma	nent monument and	i additiona	ıl infon	mation
(if any) concerning its locality are as follows: N33.709749 >				
AT ENTRANCE TO UNDERGRO	UND WORKI	NGS	, , , , , , , , , , , , , , , , , , , ,	
DATED AND POSTED on the ground this $15\pi$ day of SQTE.	MBB2,2012_			<del></del>
OCATOR(S) SERGIO ALONSO				
- eyo sie		T	\ CO1	C1AA
			m MCl d July (	

	MINING CLAIM MAP	Lode (X) Placer ( )
T mile	Gold Bullion  NW NE  SW SE	RECEIVED SILM AZ STAVE DEFICE 2012 SEP 25 P 2: 19 PHOEMIX, ARIZOMA
Maricopa Cour 2. The type of corner and location orange painted num	n monuments used are as follows: 4 wood	alt River Base and Mendian.





Flat Rate Mailing Envelope

Visit us at usps.com

INTERNATIONAL RESTRICTIONS APPLY:

Customs forms are required. Consult the International Mail Manual (IMM) at pe.usps.gov or ask a retail associate for details.

From:/Expéditeur:

SERBIO ALONSO GIG EAST 8TH ST. MINDEN, NE 68959


BLM. To:/Destinataire:


ARIZONA STATE OFFICE ONE NORTH CENTRAL AVENCE SUITE 800 PHOENIX, AZ 85004-4427

Country of Destination:/Pays de destination:



PS00001000014











Visit us at usps.com

#### INTERNATIONAL RESTRICTIONS APPLY:

Customs forms are required. Consult the International Mail Manual (IMM) at pe.usps.gov or ask a retail associate for details. From:/Expéditeur:

SERGIO ALONSO GIG EAST 8TH ST. MINDEN, NE 68959

To:/Destinataire:

ARIZONA STATE OFFICE ONE NORTH CENTRAL AVENUE SUITE 800 PHOENIX, AZ 85004-4427

Country of Destination:/Pays de destination:



PS00001000014





## DEPARTMENT OF INTERIOR BUREAU OF LAND MANAGEMENT

RUN DATE:

10/09/2012 Page 1 of 1

Input Parameters for Geographic Report with Land

System Id = CR

Admin State = AZ

Geo State = AZ

Casetype Begins With

Case Disp Txt = AUTHORIZED, CANCELLED, EXPIRED, PENDING, REJECTED, RELINQUISHED, WITHDRAWN

Mer Twp Rng =

Section =

Mtrs = 14 0040N 0100W 012, 14 0040N 0100W 999

Commodity =

Commodity Txt =

Pending Org =

Pend Org Decode =

Total Rows Returned:

0

#### TOWNSHIP 4 NORTH RANGE 10 WEST OF THE GILA AND SALT RIVER MERIDIAN, ARIZONA

	LA PAZ / MARICOPA COUNTY  MASSA PURPA PIELO OFFICE  ASSA PURPA PIELO OFFICE					STATUS OF PUBLIC DOMAIN LAND AND MINERAL TITLES		
3 29.81 2 29.77 1 29.74	4 29,67   3 29,55   2 29.45   t 29.33	4 29.28 3 29.21 2 29.17 11 29.12	4 29.02   3 28.87   2 28.71   1 28.56	4 28.40 3 28.24 2 28.08 1 27.92	4 27.75   3 27.58   2 27.40   1 27.23			
	<del> </del>							
H 6	5	4	3	. 2	1		INDEX TO SEGREGATED TRACTS   RESIRVEY	
<del></del>		/		PHX 077478 SX Hoher AU Min	2,1			
-		 						
<b>⊣</b> 7	8		10	11	12			
⊣							FOR ORDERS AFFECTING DISPOSAL OR USE OF UNIDENTIFIED LANDS WITHDRAWN FOR CLASSIFI MINERALS, WATER AND/OR OTHER PUBLIC PUR REFER TO INDEX OF MISCELLANEOUS DOCUMEN	
							Grazing Dist No 2	
ન -								
-  18	17	16	15	14	13			
		AZA 30795 Gonmunity Pit		,				
~1	AZA 24084_	PHX 075582 SX Wolver All Min						
-		[]						
-1								
			22					
<b>⊣</b> 19	20	21	22	23	24	,		
<b>⊣</b>					·			
-1			,					
-  30	29	28	27	26	25			
_								
٦								
	<u> </u>					1		
-4						1		
-i 31	32	33	34	35	36		•	
1	PHK 075589 SX MUNEF AU Min				PHIK 075582 5X Wolver All Mile	Lot 33'38'14"	ı	
MARICOPA 013		ш	<u> </u>			Long 113"13'23"V	' <u>.</u>	
010	•	SCALE 10 5 0 10 20	n chains 30 60	This plot is the	WARNING STATEMENT  Be Bureatu's Record of Title, and should be used  whic display of the township survey date. Rec- o not reflect little changes which may have been  teral movements of invers or other bodies of water,  codestral surveys for efficial survey information.		3-3-2009 BT	